ATTACHMENTS

Volume 2 - Attachments

- Mapping
- Threatened Species Assessment
- SEPP 55 Preliminary Assessment
- Wastewater Management Report
- Net Community Benefit Test
- Flood Studies
- Town Planning Demand report

Volume 3 - Attachments

- Pages from Moree Plains Shire Growth Management Strategy
- Aboriginal Heritage Information Management System reports
- Correspondence

Page 24 of 25

Reference: 203-007

Planning Proposal to Amend Moree Plains Local Environmental Plan 2011

Proposed Rezoning of Land Lots 11, 12, 13, 46 and 227 in DP 755980 Kentucky Rd, Boggabilla


Client: Bedajama Pty Ltd
C/- SMK Consultants Pty Ltd
PO Box 774 MOREE NSW 2400

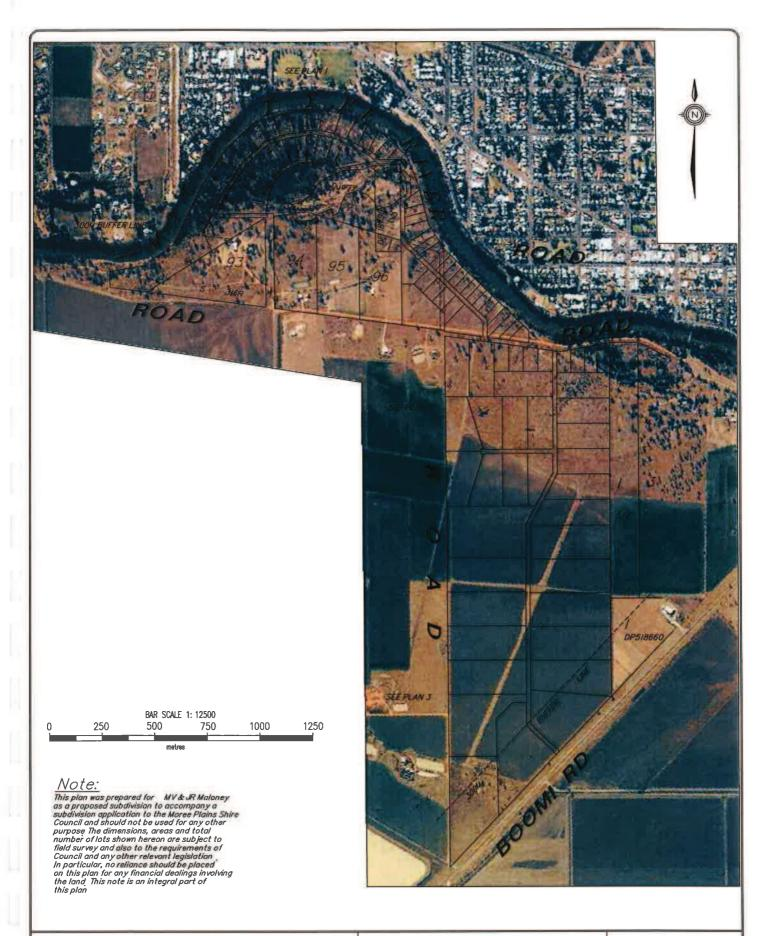
Volume 2
Specialist Reports

December 2013

Contents:

- Mapping
- Threatened Species Assessment report
- SEPP 55 Preliminary Assessment
- Wastewater report
- Net Community Benefit Test
- Flood Studies
- Town Planning Demand report





8 JR MOLONEY

CONSULTANTS PTY LTD.

Drawn JJ 19/02/2007 hecked

130 Marsholl St Goondwind 4390 Ph (07)4671 2445 Fax (07)4671 2551 E'Mail qld@emk.com.au 34 Frome St Morse 2400 Ph (02)6752 1640 Fax (02)6752 5070

FBK

203007

PLAN OF PROPOSED LOTS 1-60 BOOMI ROAD BOGGABILLA

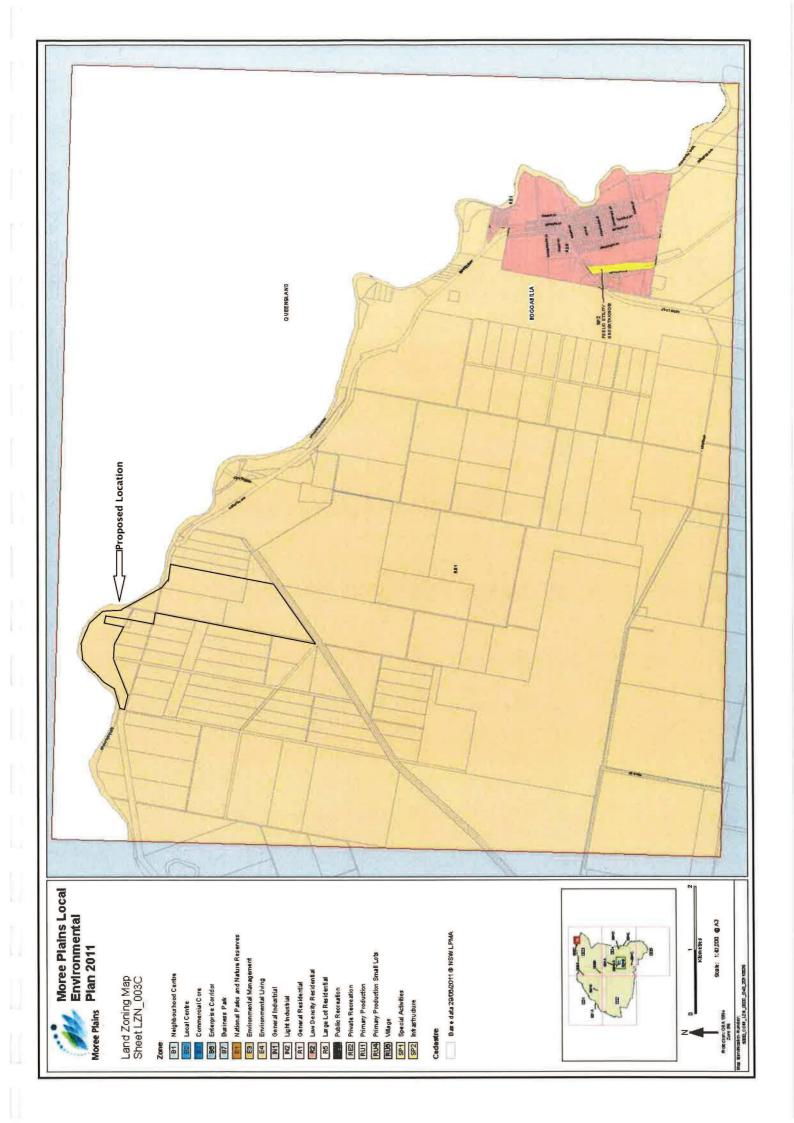
PARISH: BOGGABILLA COUNTY: STAPYTON

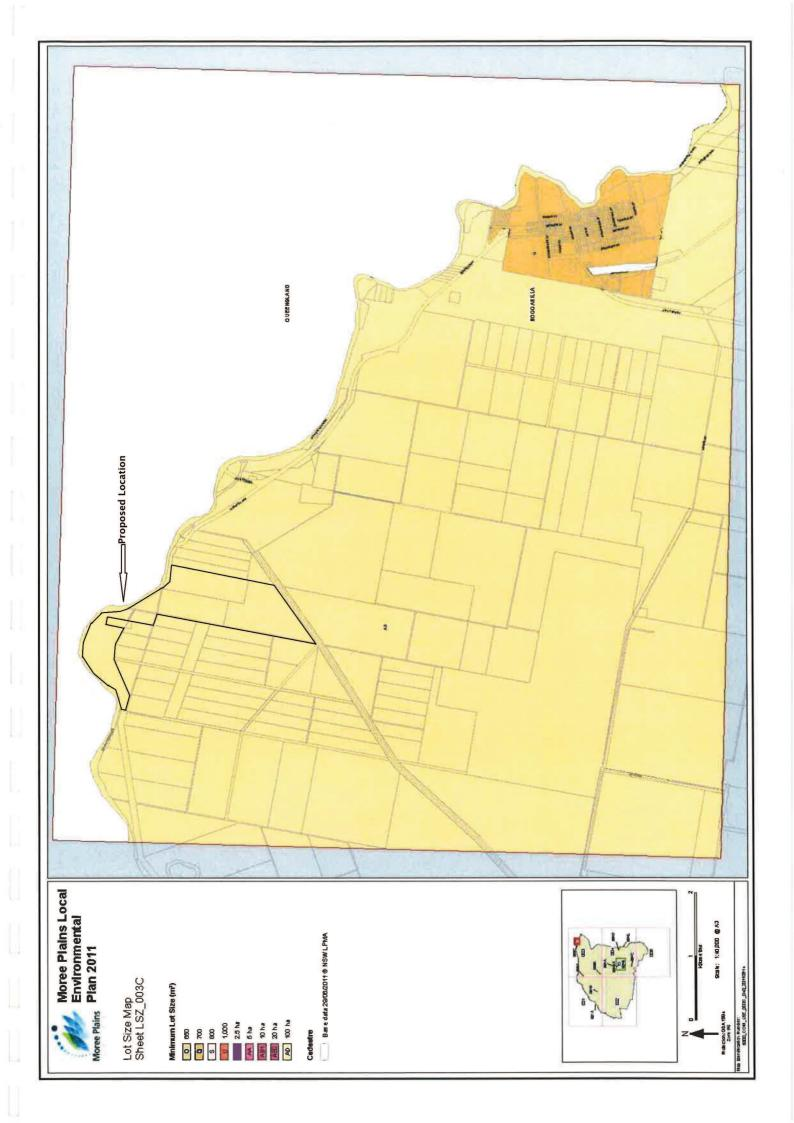
SCALE: 1:12500

203007-2

A3

Current LEP Mapping





Proposed LEP Mapping

